



COMPREHENSIVE PLAN UPDATE 2021

QUEEN ANNE'S COUNTY, MARYLAND

PRESENTATION TO

PLANNING COMMISSION JUNE 10, 2021

TOWN PLANNING FRAMEWORK & COMMUNITY PLANS



• • • • •

COMPREHENSIVE PLANNING ROLES

County Commissioners

Initiates plan update, reviews PC draft, holds public hearing, votes on draft (adopt in full, in part, or send back to PC with direction for revision) - Adopts Plan

Planning Commission

Responsible for developing plan, reviews and comments on drafts, provides input and direction, contemplates any rezoning requests, holds public hearing, recommends approval

QAC Planning & Zoning Staff

Oversees the coordination between the consultant and all partners (noted below), provides direction and input, and reviews and comments on drafts

Consultants

Contracted by the County Commissioners (via the PnZ Department) to manage the Plan Update. This entails the analyses, lead public discussions, incorporate input, prepare graphics, coordinate input from all sectors, and develop draft Plan Update

 Stakeholders, Partners, Technical Committee All provide comments and edits to particular elements or broad, overarching concepts

THE PUBLIC

Encouraged to engage in surveys, questions, direct inquiries, potential rezoning requests, visioning sessions, special topic sessions, public hearings

WHERE IS QAC IN THE OVERALL STATE OF MARYLAND COMPREHENSIVE PLANNING PROCESS?

- A total of five MD counties last updated their Comprehensive Plans in 2010
 - Queen Anne's
 - Baltimore
 - Caroline
 - Cecil
 - St. Mary's
- The State of Maryland requires the Plan to be updated every 10 years, putting all five counties on the same Comprehensive Plan cycle.
- Currently, of the five, Baltimore County is the only other county jurisdiction in the process of updating their Plan.
 - Baltimore County has projected that its Plan will be adopted in the Spring of 2022.
 - QAC has projected that our Plan will be adopted in the Winter of 2021.
- Anne Arundel adopted their previous Plan in 2009 and adopted its most current Plan in the Spring of 2021. The process began in 2017.

• • • •

PROJECT STATUS

COMPLETED

IN PROCESS

- 1 Special Topic Workshop (6/15)
- 3 Technical Committee Meetings
- Working Drafts

Town Planning Framework; Community Plans; Kent Narrows Community Plan UPCOMING

Pending Drafts

Land Use; Environmental Resources; Implementation; Appendices

- Full Draft & PC Review
- Official Comment

60-day Comment Period; Public, State Clearinghouse & Intergovernmental

- PC Public Hearing & Recommendation
- CC Public Hearing & Adoption





✓ Community Survey

✓ 5 Visioning Workshops

✓ 7 Special Topic Workshops

✓ Initial Drafts

Introduction; County Profile; Community Facilities & Services; Transportation; Historic & Cultural Resources; Economic Development; Housing; Town Planning Framework; Community Plans; Kent Narrows Community Plan



• • • •

VISIONING & SPECIAL TOPIC WORKSHOP ENGAGEMENT

The County held 5 Visioning Workshops

- 227 Total Participants
- VIS #1 Countywide & North County 44 Participants
- VIS #2 Countywide & Chester/Stevensville 43 Participants
- VIS #3 Countywide & Grasonville 58 Participants
- VIS #4 Countywide & Kent Narrows 43 Participants
- VIS #5 Countywide & North County 39 Participants



The County held 7 of 8 Special Topic Workshops

229 Total Participants

- STW #1 Community Facilities, Open Space & Recreation 24 Participants
- STW #2 Environment, Transportation 32 Participants
- STW #3 Historic & Cultural Resources 32 Participants
- STW #4 Housing 27 Participants
- STW #5 Economic Development & Tourism, Town Planning 51 Participants
- STW #6 Kent Narrows Community Plan 34 Participants
- STW #7 Community Plans 29 Participants
- STW #8 Land Use, Priority Preservation June 15



HOW DOES OUR OUTREACH STACK UP AGAINST OTHER MD COUNTIES?

(PERCENTAGES NOTED BELOW ARE BASED ON COUNTY POPULATION)

Queen Anne's Co. (pop. 49,632)	Anne Arundel Co. (pop. 571,275)	Calvert Co. (pop. 91,511)	Dorchester Co. (pop. 32,138)	Garrett Co. (pop. 29,235)	Washington Co. (pop. 150,109)
226 Surveys – 0.46% (619 Comments)	2,102 Surveys- 0.37%	Survey Conducted	Survey Conducted		
5 Visioning Workshops– 0.46% (227 Participants)	17 Visioning Forums – 0.09% (500 Participants)	4 Open Houses– 0.47% (430 Participants)	3 Workshops – 0.16% (50 Participants)	1 Visioning Workshop	6 Visioning Workshops – 0.03% (45 Participants)
7 Special Topic Workshops– 0.46% (229 Participants)	8 Listening Sessions– 0.07% (400 Participants)	9 Issue/Topic Workshops – 0.63% (575 Participants)		3 Issue Workshops	7 Issue Workshops – 0.02% (33 Participants)
11 Technical Committee Mtgs.	Citizen Advisory Committee				6 Town PC Mtgs.
Stakeholder Interviews	Small Group Meetings		Stakeholder Interviews	Stakeholder Interviews	

•••• COMPARISON: QAC TO WASHINGTON COUNTY ENGAGEMENT

Washington Co. updated its Comprehensive Plan in 2015. Their Plan, the 2040 Comprehensive Plan, attempts to look ahead at a 20+ year planning timeframe. Their efforts were very similar to our current efforts.

Washington Co. Stakeholder Meetings

33 Total Participants

- Agriculture
 - 9 Participants
- Community Facilities 10 Participants
- Economic Development 2 Participants
- Environmental 5 Participants
- Housing 1 Participant
- Parks & Recreation 4 Participants
- Transportation 2 Participants

<u>https://comprehensive-plan-</u> washcomd.hub.arcgis.com/pages/documents

QAC Special Topic Workshops (to date) 229 Total Participants

- STW #1 Community Facilities, Open Space & Recreation 24 Participants
- STW #2 Environment, Transportation 32 Participants
- STW #3 Historic & Cultural Resources 32 Participants
- STW #4 Housing 27 Participants
- STW #5 Economic Development & Tourism, Town Planning 51 Participants
- STW #6 Kent Narrows Community Plan 34 Participants
- STW #7 Community Plans 29 Participants

PROJECT OUTREACH – RECENT OUTREACH EFFORTS

- Special Topic Workshops, Reminders & Updated County Spotlight
 - #8 Land Use & Priority Preservation
- Technical Committee Meetings
 - #5a Town Planning
 - #5b Community Plans
- Hardcopy Presentations Available
- Social Media Posts

- Interviews with various QAC staff and community stakeholders
- Project Email Updates
- Project Website Updates
 - Meeting materials
 - QOW Updates
 - Draft Chapters

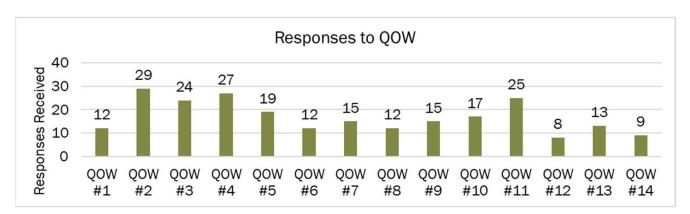




• • • •

PROJECT OUTREACH – PROJECT WEBSITE INTERACTIONS

- 240 Total Update Subscribers + 322 Total County Staff & Organization Contacts
- 1,599 Total Project Website Users
 - 2,865 Total Sessions
 - 6,901 Total Page Views
- Top Origins:
 - Direct to Project Website
 - Google
 - County Website
 - Yahoo
 - Instagram
 - Facebook
 - Chamber of Commerce







PlanQAC 2021

CHAPTER 10 TOWN PLANNING FRAMEWORK

ve and work, w and strategic la hat identify and maintain adequ iere.	The Queen Anne's County is to maintain and ording collaboratively to improve the quality and use planning and regulation; develop injmenent, solution in the best interest of uate community facilities, infrastructure, and INTERSONSBILITY Description of how this Chapter addresses Fiscal Responsibility. SIXSTAINABE FEORYTH
PLAN T	FISCAL RESPONSIBILITY Description of how this Chapter addresses Fiscal Responsibility.
	Description of how this Chapter addresses Fiscal Responsibility.
(P)	SUSTAINABLE COOMTU
	Description of how this Chapter addresses Sustainable Growth.
S.	COMMUNITY REVITALIZATION Description of how this Chapter addresses Community Revitalization.
	RESOURCE PRESERVATION & CONSERVATION Description of how this Chapter addresses Resource Conservation & Preservation.
2	HEALTH & RESILIENCE Description of how this Chapter addresses Health & Resilience.
<u>ረ</u>	ዾዾኇቇ፼
k cooperatively neorporated jur icipation.	to direct a significant portion of the County's risdictions.
s.	
	cooperatively corporated ju cipation.

CONTENTS

- Guiding Principles & Legislation
- Relationship of County-Town Planning
- Town Profiles
- BMPs, Tools & Techniques
- Strategies & Actions

KEY ISSUES FOR DISCUSSION

- Relationship of County-Town Planning
- Town Plan Consistency
- Municipal Growth Elements
- Municipal Annexation





• • • •

PlanQAC 2021

CHAPTER 11

Page 11-1

11. Community Plans

The vision for Planning Areas within Queen Anne's County is to maintain and enhance the communities as great places to live and work, working collaboratively to improve the quality of life through effective and strategic land use planning and regulation, develop antorehips in the area of shared resources that identify and implement solutions in the best interest of residents and other stakeholders; provide and maintain adequate community facilities, infrastructure, and services, and maintain community atmosphere.

OVERVIEW	COMMUNITY PLANNING PROCESS
Maintaining connections from the past to the present to create the future is about well- comprehensive, consistent, and continuous County Janning, Historica, Janning efforts, economic Intervision of agricultural land, promotion of historical settlement patterns, economic obmarket, and innovation through design. The Community Plans and the County Comprehensive Plan, through their implementation, strive to achieve the following: Improve quality of Irlfe Maintain community stransphere Develop partnerships Develop partnerships Conduct strateging land use planning/regulation Provide efficient transportation solutions Provide efficient transportation solutions	Implementation of previous County Comprehensive Prians resulted in the development of three Community Plans for County designated Planning Areas: Chester/Stevensville Gresorville Kent Narrows The planning processes involved ocordination to draft Community Plans for public and State agency review public hearings, modifications, and approval and adoption by the County Board of Commissioners.
These plans are the foundation for current and future decision making, applying source planning principles guided by sustainable smart growth management strategies. These strategies are dependent on a comprehensive, continuous, and collaborative elationship with respect to both planning and mplementation.	

RELEVANT STATE VISIONS **** �� 001 🚀 キ 😒 兪 区 乡 谷 🏜 圓

Community Plans PlanQAC 2021 PC REVIEW DRAFT 2021-06-10








PlanQAC 2021

CHAPTER 11



comprehensive, continuous, and collaborative relationship with respect to both planning and implementation. RELEVANT STATE VISIONS



Community Plans PlanQAC 2021 PC REVIEW DRAFT 2021-06-10 Page 11-1



CONTENTS

- Guiding Principles & Legislation
- Community Planning Relationship
- Community Plan Background
- Community Profiles
- Community Planning Issues
- BMPs, Tools & Techniques
- Strategies & Actions

OVERALL KEY ISSUES FOR DISCUSSION

- Community Planning Relationship
- Sewer Capacity & APFO Limitations



COMMUNITY PLANS – COMMUNITY ISSUES FOR DISCUSSION

CHESTER/STEVENSVILLE

- Affordable Housing
- Bay Bridge Traffic
- Climate Change & Sea Level Rise Resiliency
- Community Connectivity
- Maintaining Community Character
- Public Water Access
- Vibrant & Walkable Downtown

GRASONVILLE

- Affordable Housing
- Built Environment Aesthetics
- Leveraging Traveling Public
- Pedestrian & Bike Connectivity
- Reestablish Character & Sense of Community
- Revitalizing Main Street
- Workforce Education & Development





PlanQAC 2021

KENT NARROWS



WALLACE MONTGOMERY

CONTENTS

- Guiding Principles & Legislation
- Planning Process
- Community Profile

Planning Area & Regional Context; Demographics; Land Use; Environmental Resources; Transportation; Economic Development

Community Planning Issues

Strengths & Assets; Weaknesses & Concerns; Planned/Pending Development; Parking & Storage; Special Taxing District; Public Lands, Parks & Open Space; Marinas; Niche Markets; Opportunity Sites; Infrastructure Improvement Needs

Planning Recommendations

Recommendations; Design & Architectural Guidelines; Viewscape Preservation & Enhancement; Signage & Gateways; Streetscape Concepts



PlanQAC 2021

KENT NARROWS



WALLACE MONTGOMERY

KEY ISSUES FOR DISCUSSION

- Additional KNDF Technical Review
- Sewer Capacity & APFO Limitations
- Property Redevelopment
- Water-based Heritage
- Niche Markets & Tourism
- Pedestrian & Bicycle Facilities
- Parking
- Marinas & Amenities
- Design & Architectural Guidelines
- Gateway Enhancement



$\bullet \bullet \bullet \bullet \bullet \bullet$

NEXT STEPS

UPCOMING DATES & PC REVIEW TOPICS

Special Topic Workshops

A9

JUN 15 Land Use (incl. Priority Preservation)

Planning Commission Meetings A10 JUN 24 Workshop – Environment, Community Facilities & Services

JUL 8 Workshop – Land Use (incl. Priority Preservation), Implementation





Slide 16

A9 please mention specific details! Author, 6/9/2021

A10 What are the topics? put the PC stuff all together Author, 6/9/2021

NEXT STEPS

SPECIAL TOPIC WORKSHOPS

Land Use (incl. Priority Preservation)

Tuesday, June 15

6:30pm - 8:00pm

Virtual Workshop

In-person Viewing Option at Sudlersville Fire Hall

PLANNING COMMISSION MEETINGS

June 24, 2021

Environment Community Facilities

<u>July 8, 2021</u>

Land Use (incl. Priority Preservation) Implementation





NEXT STEPS – PROPOSED ADOPTION TIMELINE

PLANNING COMMISSION DRAFT REVIEW

August 12 (normal meeting)

- Review full draft plan
- Schedule public hearing
- Open for written testimony

PUBLIC REVIEW

August 12-PC Public Hearing

- Written testimony accepted
- Submit draft to State Clearinghouse

JOINT PC/CC UPDATE & COMMENT REVIEW

October 26

- Project update A11
- Public comment review
- No discussion at this time



PLANNING COMMISSION PUBLIC HEARING

November 11

- Public hearing
- Recommendation to County Commissioners
 COUNTY COMMISSIONER INTRODUCTION
 November 23
- Introduce adoption ordinance
- Schedule public hearing


COUNTY COMMISSIONER PUBLIC HEARING

December 14

- Public hearing
- Commissioner vote (adopt in whole, adopt in part, return to Planning Commission)



A11 project update, no discussion at this time Author, 6/9/2021



QUESTIONS OR COMMENTS

Lauren Good

Wallace Montgomery | Project Manager

lgood@wallacemontgomery.com | https://www.qacplan2021.com



